

Memo Date 4 April 2022

To: Phill Reid, Manager Planning – Auckland-wide

From: Jo Hart – Senior Policy Planner, Regional, North, West and Islands

Subject: Plan Modification: Clause 20A modification to Auckland Unitary Plan

Corrections are required to the Auckland Unitary Plan (Operative in Part) 2016 (the AUP).

I seek your approval of this plan modification pursuant to clause 20A, first schedule, Resource Management Act 1991.

You have delegated authority, as a tier four manager, to make a decision to correct an error to an operative plan under clause 20A. Schedule 2A of the Auckland Council Combined Chief Executives Delegation Register¹ authorises all powers, functions, and duties under RMA's first schedule (except clause 17 which cannot be delegated) to tier four positions.

D. L O C	
Rule or Section of	Chapter K Designations
Unitary Plan	Auckland Council
	GIS viewer
Subject Site (if	n/a
applicable)	
7,1	
Legal Description (if	n/a
applicable)	
applicable)	
Nature of change	A Clause 20A modification is required to correct Chapter K
Mature or change	Designations and the GIS viewer in the AUP.
	Designations and the GIS viewer in the AOF.
	Discussion
	Discussion
	In accordance with Section 184A of the Resource Management Act
	1991 (the Act), designations lapse five years after being included in
	the plan unless the designation has been given effect to or the
	designation specified a different period when incorporated into the
	plan.
	Auckland Council, as the territorial authority, may within three months
	before the expiry of a lapse date, resolve that it has made, and is
	continuing to make, substantial progress or effort towards giving effect
	to the designation and fix a longer period (section 184A(3(b) of the
	Act).
	noi).
	Augkland Council (Dlang and Dlagge) advised the internal
	Auckland Council (Plans and Places) advised the internal
	departments responsible for the various lapsing desingations in
	February 2021 requesting:
	Confirmation as to which any designations due to expire in
	2021 had either been given effect to and if not whether a



	T			
	longer la	apse period is re	equired	
		ively if the desig removed from th	gnations should be allow ne AUP	ed to lapse
		v and confirmati tion was correct	on of whether the inform	nation of each
Effect of change	lapsed designa	These changes are minor in nature. The amendments to remove the lapsed designations are an administrative requirement under section 184A of the Act.		
			uncil designations that land eved from the AUP.	apsed on 15
	The removal of	the designation ides greater righ	n either the environment is from private land has a nts to the landowner that	a beneficial
Changes required to be made (text/in-text diagrams)	Removal of lapsed designations Amend Chapter K Designations, Auckland Council in the Operative in Part version. Remove the below lapsed designations from Chapter K Designations – Auckland Council:			
	Designation Number	Designation Name	Purpose	Location
	406	View Road Local Park	Local park including esplanade reserve, accessway and	36 View Road, Warkworth.
			walkways. Works include operation, maintenance and upgrade of land for the aforementioned purposes.	warkworui.



408	Gurnard Road Local Park	Local park including esplanade reserves, accessways and walkways. Works include parking, operation, maintenance and upgrade of land for the aforementioned purposes	Lot 1 DP 51255 (Ara Wēiti Road, Redvale)
411	Omaha Drive Refuse Station	Refuse transfer station	31 Omaha Drive (part of Lot 1 DP 147396)
414	Devonport Library	Community facility - for community recreation and gathering, and formal and informal learning including community centres, halls, libraries, child care and markets. Works include buildings, parking, operation, maintenance and upgrade of land for the aforementioned purposes.	R2 Victoria Road, Devonport
613	Ormiston Road Stormwater Management Area	Stormwater Management Area for the purpose of protecting the stream and minimise the risk of flooding to properties	128 Ormiston Road, Flat Bush



	Designation Number	Designation Name	Purpose	Location
	406	View Road Local Park	Local park including esplanade reserve, accessway and walkways. Works include operation, maintenance and upgrade of land for the aforementioned purposes.	36 View Road, Warkworth
	407 and 409	Alnwick Street Local Park	Local park including esplanade reserve, accessway and walkways. Works include operation, maintenance and upgrade of land for the aforementioned purposes.	Lot 1 DP 529663 (5° Alnwick Street, Warkworth
	408	Gurnard Road Local Park	Local park including esplanade reserves, accessways and walkways. Works include parking, operation, maintenance and upgrade of land for	Lot 1 DP 51255 (Ara Wēiti Road Redvale)

Omaha Drive

Refuse

Station

Library

Devonport

411

414

the aforementioned

Community facility -

gathering, and formal and informal learning including community

for community

recreation and

centres, halls, libraries, child care and markets. Works include buildings, parking, operation,

transfer

31 Omaha Drive (part

of Lot 1 DP

R2 Victoria

Devonport

147396)

Road,

purposes

Refuse

station



			maintenance and upgrade of land for the aforementioned purposes.	
	613	Ormiston Road Stormwater Management Area	Stormwater Management Area for the purpose of protecting the stream and minimise the risk of flooding to properties	128 Ormiston Road, Flat Bush
Attachments		Corrected Aucunderscore)	esignation text (strikethrokland Council designation	

Prepared by:	Text Entered by:
Jo Hart	Bronnie Styles
Senior Policy Planner	Planning Technician
Signature:	Signature:
(Styl	Blotyle
Maps prepared by:	Reviewed by:
Natalia Liana	Eryn Shields
Geospatial Analyst	Team Leader
Signature:	Signature:
Lil	Ey Shields
Decision:	
I agree to authorise the Clause 20A modification using my delegated authority	
Phill Reid	
Manager Planning – Auckland-wide Date: 5 April 2022	
Signature:	
Milio Alil	

Attachment 1:

Corrections to designation text (strikethrough)

406 View Road Local Park

Designation Number	406
Requiring Authority	Auckland Council
Location	36 View Road, Warkworth
Rollover Designation	Yes
Legacy Designation	Designation 104, Auckland Council District Plan (Rodney Section) 2011
Lapse Date	Five years from being operative in the Unitary Plan unless given effect to prior

Purpose

Local park including esplanade reserves, accessways and walkways. Works include parking, operation, maintenance and upgrade of land for the aforementioned purposes.

Conditions

No conditions.

Attachments

407 Alnwick Street Local Park

Designation Number	407
Requiring Authority	Auckland Council
Location	Alnwick Street (Pt Allotment 68 PSH of Mahurangi), Warkworth
Rollover Designation	Yes
Legacy Designation	Designation 151, Auckland Council District Plan (Rodney Section) 2011
Lapse Date	Five years from being operative in the Unitary Plan unless given effect to prior

Purpose

Local park including esplanade reserves, accessways and walkways. Works include parking, operation, maintenance and upgrade of land for the aforementioned purposes.

Conditions

No conditions.

Attachments

408 Gernard Road Local Park

Designation Number	408
Requiring Authority	Auckland Council
Location	Gurnard Road (Lot 1 DP 51255), Stillwater
Rollover Designation	Yes
Legacy Designation	Designation 154, Auckland Council District Plan (Rodney Section) 2011
Lapse Date	Five years from when the Unitary Plan becomes operative unless given effect to prior

Purpose

Local park including esplanade reserves, accessways and walkways. Works include parking, operation, maintenance and upgrade of land for the aforementioned purposes.

Conditions

No conditions.

Attachments

409 Alnwick Street Local Park

Designation Number	409
Requiring Authority	Auckland Council
Location	Alnwick Street (Pt Allotment 68 PSH of Mahurangi), Warkworth
Rollover Designation	Yes
Legacy Designation	Designation 158, Auckland Council District Plan (Rodney Section) 2011
Lapse Date	Five years from when the Unitary Plan becomes operative unless given effect to prior

Purpose

Local park including esplanade reserves, accessways and walkways. Works include parking, operation, maintenance and upgrade of land for the aforementioned purposes.

Conditions

No conditions.

Attachments

411 Omaha Drive Refuse Station

Designation Number	411
Requiring Authority	Auckland Council
Location	31 Omaha Drive, Omaha
Rollover Designation	Yes
Legacy Reference	Designation 109, Auckland Council District Plan (Rodney Section) 2011
Lapse Date	Five years from being operative in the Unitary Plan unless given effect to prior

Purpose

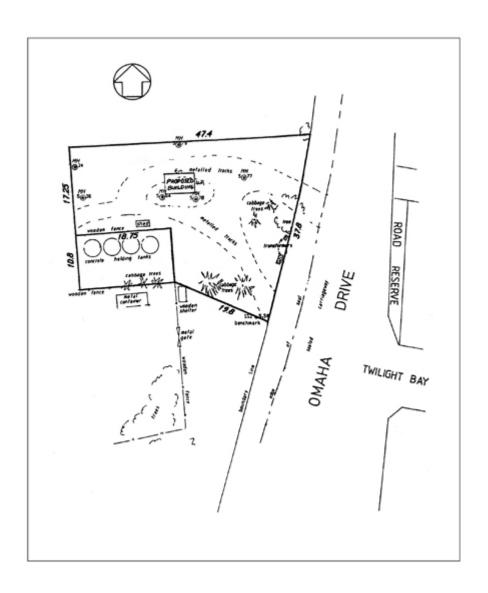
Refuse transfer station.

Conditions

No conditions.

Attachments

Plan of the Refuse Transfer Station



414 Devonport Library

Designation Number	414
Requiring Authority	Auckland Council
Location	2 Victoria Road, Devonport
Rollover Designation	Yes
Legacy Designation	Designation 186, Auckland Council District Plan (North Shore Section) 2002
Lapse Date	Five years from being operative in the Unitary Plan unless given effect to prior

Purpose

Community facility - for community recreation and gathering, and formal and informal learning including community centres, halls, libraries, child care and markets. Works include buildings, parking, operation, maintenance and upgrade of land for the aforementioned purposes.

Conditions

- 1. Where any works or development involve the demolition of, or alterations or additions to a scheduled historic heritage place, an Outline Plan of Works is required.
- 2. The following shall be submitted with the Outline Plan of Works:
- a. An assessment of the effects on the historic heritage values of the place; and
- b. A consideration of alternative methods and/or appropriate mitigation to prevent or avoid damage, loss or destruction of the values of the historic heritage place

Exemptions:

Conditions 1 and 2 do not apply in the following circumstances:

- i. In respect of buildings or structures, the redecoration, repair and/or insignificant alteration of any existing fabric or detailing carried out in a manner and design and with materials similar in appearance to those originally used, which does not detract from those features for which the place has been scheduled:
- ii. Any routine maintenance which does not destroy, compromise, damage or impair the heritage values of the scheduled place; or
- iii. Where there is a conservation plan or similar plan for the management of the scheduled historic heritage place and the proposed new works are in accordance with this conservation plan.
- 3. An outline plan of works for any works or development shall include an assessment of effects and appropriate mitigation of impacts in relation to the coastal and landscape values of the site.

Advice Notes

- 1. Work affecting both recorded and unrecorded pre-1900 archaeological sites (including surface and sub-subsurface marine and terrestrial deposits, building or structures) is subject to an authority under the Historic Places Act 1993. Any activity that may modify, damage or destroy an archaeological site requires an authority from the New Zealand Historic Places Trust (NZHPT) in order for the work to proceed lawfully. If an unrecorded archaeological site is discovered while undertaking work, work must cease and the NZHPT advised of the discovery. The NZHPT will inform the designating authority of the protocol, which may require obtaining a retrospective authority to modify. In addition to advising the NZHPT, Council's Heritage Unit shall be advised of the discovery.
- 2. Examples of evidence of archaeological sites include (but are not limited to) burnt and fire cracked stone, charcoal, rubbish heaps including shell, bone and/or glass and crockery, ditches, banks, pits, old building foundations, artefacts of Māori and European origin or human burials.

3. The requiring authority and operational staff are encouraged to seek advice from council's Heritage Unit prior to undertaking the exemptions to the condition in order to confirm an outline plan is not required.

Attachments

613 Ormiston Road Stormwater Management Area

Designation Number	613	
Requiring Authority	Auckland Council	
Location	128 Ormiston Road	
Rollover Designation	Yes	
Legacy Reference	Designation 306, Auckland Council District Plan (Manukau Section) 2002	
Lapse Date	Five years from being operative in the Unitary Plan unless given effect to prior	

Purpose

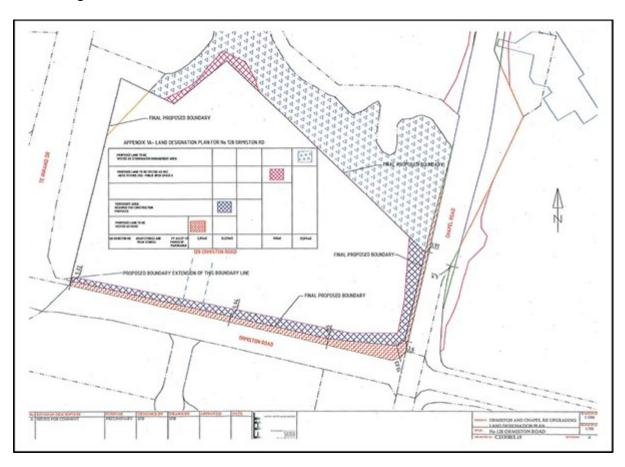
Stormwater Management Area for the purpose of protecting the performance of the stream and minimise the risk of flooding to properties.

Conditions

- 1. The scope and extent of the works envisaged within the designation shall be in accordance with the Notice of Requirement and the plans submitted with the Notice of Requirement (identified as Council reference Proposal 37431) and subject to any modification required to comply with the conditions set out below.
- 2. Land taken or held for the works shall be maintained to a reasonable standard until the physical works commence and for the duration of the construction works.

Attachments

Land Designation Plan



Attachment 2:

Corrected Auckland Council designation schedules (strikethrough/underscore)

Designation Schedule - Auckland Council (1/3)

North and West

Number	Purpose	Location	
400	Regional park	1181 Takatu Road, Takatu Peninsula, Tawharanui	
401	Regional park	190 Ngarewa Drive, Mahurangi West; Ridge Road, Mauhurangi East; and Big Bay and Lagoon Bay, Mahurangi East	
402	Regional park	1501 Whangaparoa Road, Army Bay Whangaparoa	
403	Regional park	447 Motutara Road, Muriwai	
404	Regional park	114 Scandrett Road, Mullet Point, Mahurangi East	
405	Withdrawn		
406	<u>Lapsed</u> Local park	36 View Road, Warkworth	
407	<u>Lapsed</u> Local park	Alnwick Street (Pt Allotment 68 PSH of Mahurangi), Warkworth	
408	<u>Lapsed</u> Local park	Gurnard Road (Lot 1 DP 51255), Stillwater	
409	<u>Lapsed</u> Local park	Alnwick Street (Pt Allotment 68 PSH of Mahurangi), Warkworth	
410	Refuse disposal	141 Rustybrook Road, Wellsford	
411	<u>Lapsed</u> Refuse transfer station	31 Omaha Drive, Omaha	
412	Refuse disposal	307 Leigh Road, Ti Point	
413	Refuse disposal	55 Lawrie Road, Snells Beach	
414	<u>Lapsed</u> Community facility	2 Victoria Road, Devonport	
415	Regional park	2000 Beach Road, Long Bay	
416	Regional park	2911 South Head Road, South Head	
417	Rosedale Landfill	62 Greville Road, Albany	
418	Regional park - for recreational use	300 Scenic Drive, Titrangi; 601 Huia Road, Parau; and, Whatipu Road, Huia	
419	Cemetery and crematorium	4128A Great North Road, Glen Eden	
420	Cemetery	54 O'Neills Road, Swanson	
421	Local park	9-15 Alderman Drive, Henderson	
422	Local park	1-19 Sunnyvale Road, Swanson	
423	Park service centre	75 Glen Road, Massey	
424	Local park	45 Woodglen Road, Glen Eden	
425	Waitākere Resource Recovery Park	50 The Concourse, Henderson	
426	Regional park	184 Hungry Creek Road, Mahurangi West	
427	Regional park	37 Schischka Road, Wenderholm	
428	Utility reserve - public toilets	66 Main Road, Kumeu	

429	Regional park	415 Run Road, Tapora	
430	Regional park	Southern part of Pakiri Coast (vicinity of Witten Road, Spencer Road and M Greenwood Road)	
R431	Regional park	Pakiri River Road, Pakiri Coast	
R432	Regional park	Te Arai Point Road, Te Arai	

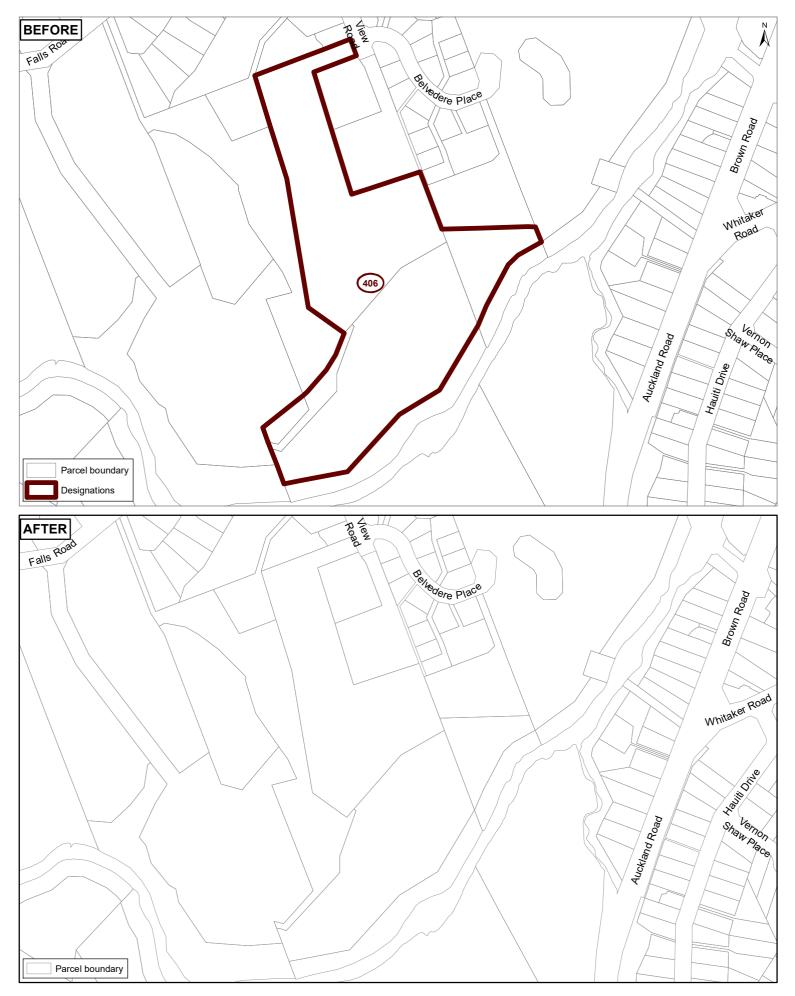
Designation Schedule - Auckland Council (3/3)

South

Number	Purpose	Location
600	Regional park	265 Kawakawa Bay Coast Road, Clevedon
601	Regional park	Moumoukai Road, Hunua
602	Regional park	100 Hill Road, Manurewa
603	Regional park	44R Maraetai Road, Maraetai
604	Regional park	95 Deerys Road, Orere Point
605	Regional park	933R North Road, Clevedon
606	Local and sports park	14 Miami Street, Mangare East
607	Cemetery and cremotorium	361 Puhinui Road, Papatoetoe
608	Regional park	1168 Clevedon-Kawakawa Road, Clevedon
609	Regional park	66 Wellesley Road, Mangere Bridge
610	Withdrawn	
611	Greenmount Landfill	1 Harris Road, East Tamaki
612	Whitford Landfill	373 Whitford-Maraetai Road, Whitford
613	<u>Lapsed</u> Stormwater Management Area	128 Ormiston Road, Flat Bush
614	Rubbish dump	109 and 151 Hunua Road, Drury
615	Rubbish dump	109 Hunua Road, Drury
616	Regional park	216 Brook Road, Waiuku
617	Stock pound	Buckland Road (Lot 1 DP 55095), Buckland
618	Fire station	460 Clarks Beach Road, Pukekohe
619	Depot and transfer station	5 Hosking Place, Waiuku
620	Whitford Quarry	401 Trig Road, Whitford
621	Depot	2R Bells Road, Pakuranga
622	Construction, operation and maintenance of a stormwater pond	2 Popes Road and 22 Popes Road, Takanini
623	To construct, operate and maintain a stormwater corridor (including a channel for the conveyance of stormwater, planting and provision for pedestrian footpaths and cycleways in an area of public open space) to convey the 1 per cent AEP* storm event flows from the upper Papakura Central Catchment to the McLennan Wetland *AEP means Annual Exceedance Probability (AEP), where the 1% AEP storm event is the probability of exceeding a given flood event level within a period of a year, where there is a 1 per cent chance or greater probability of flooding occurring in an area in 1 year.	Takanini, within blocks surrounded by: Walters, Cosgrave, Grove and Old Wairoa Roads; Hamlin, Cosgrave and Old Wairoa Roads; and Old Wairoa, Papakura – Clevedon and Cosgrave Roads specifically: Lot 1 DP21849, Lot 2 DP21849, Lot 4 DP188918, Lot 2 DP 55480, Lot 3 DP55480, Lot 2 DP159502, Lot 1 DP69608, Lot 2 DP69608, Lot 200 DP490095; 50 metre section of Cosgrave Road adjacent to 84 Cosgrave Road 25 metre section of Old Wairoa Road east of Ancroft Street

Attachment 3:

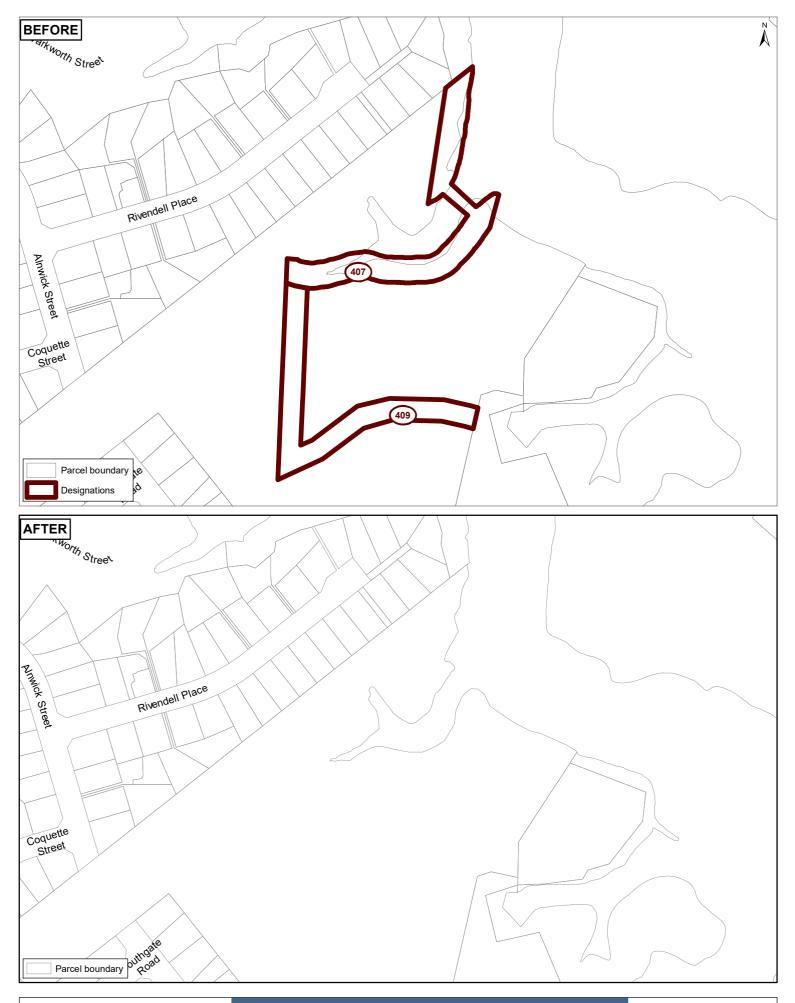
GIS Viewer





Designation Number 406
View Road Local Park
Auckland Council

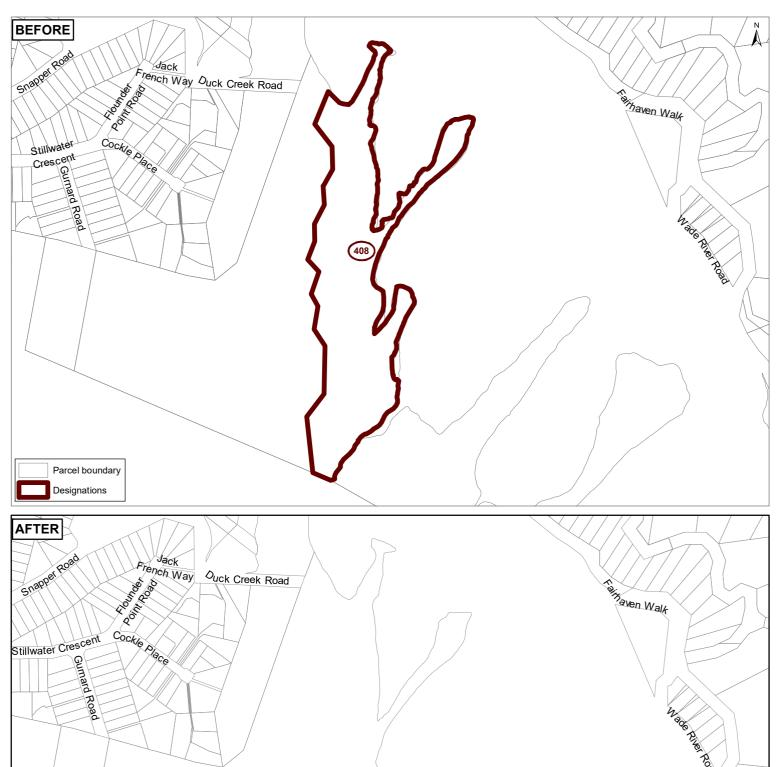






Designation Number 407 and 409
Alnwick Street Local Park
Auckland Council





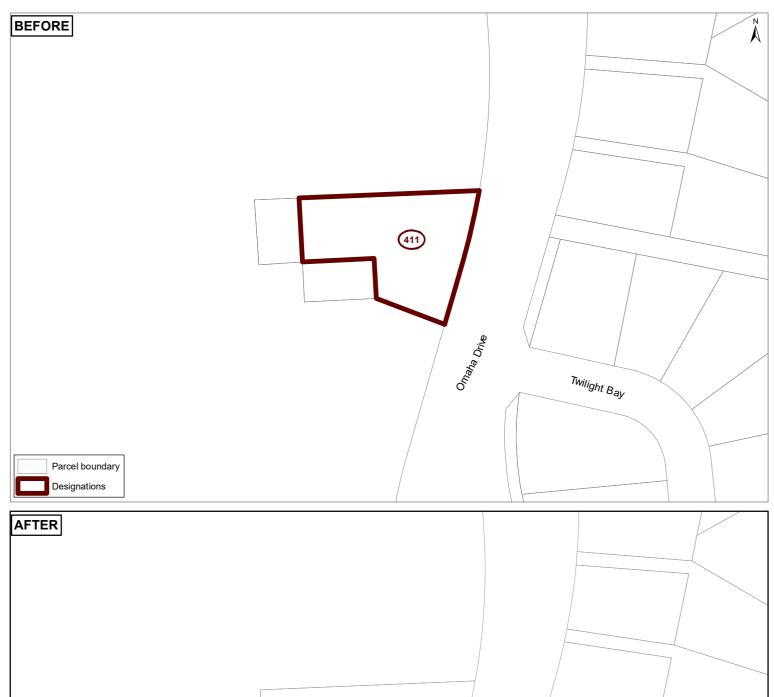


0 35 70 140 Metres

Whilst due care has been taken, Auckland Council gives no warranty as to the accuracy and completeness of any information on this map/plan and accepts no liability for any error, omission or use of the information.

Designation Number 408 Gurnard Road Local Park Auckland Council





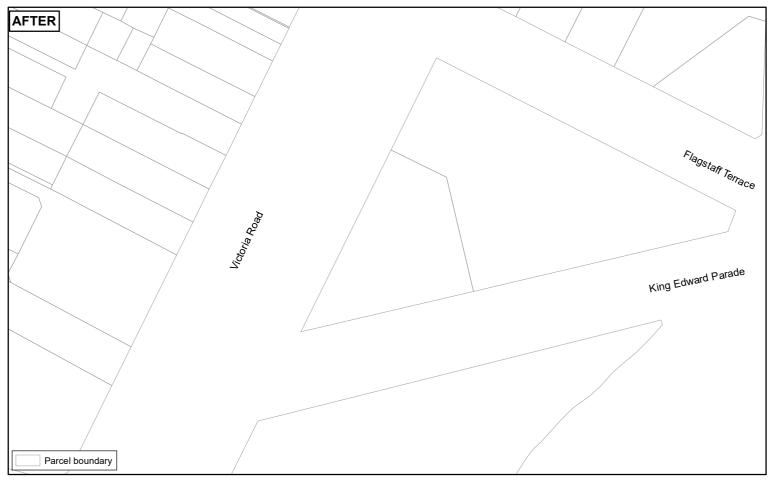




Designation Number 411 Omaha Drive Refuse Station **Auckland Council**



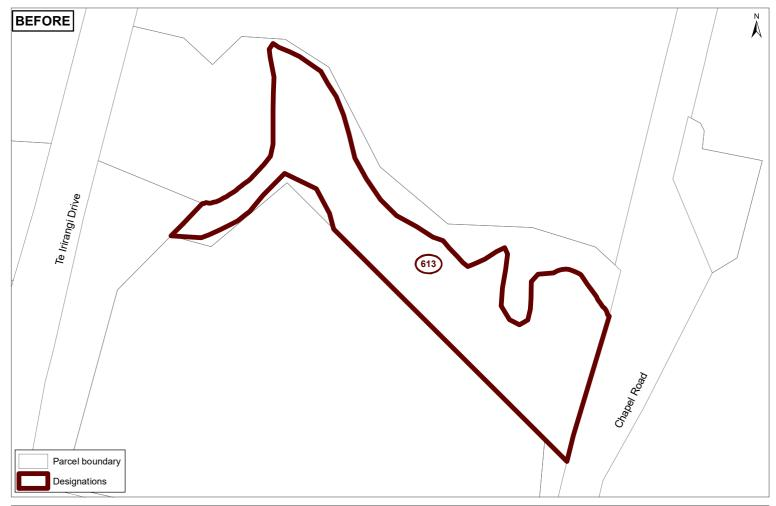


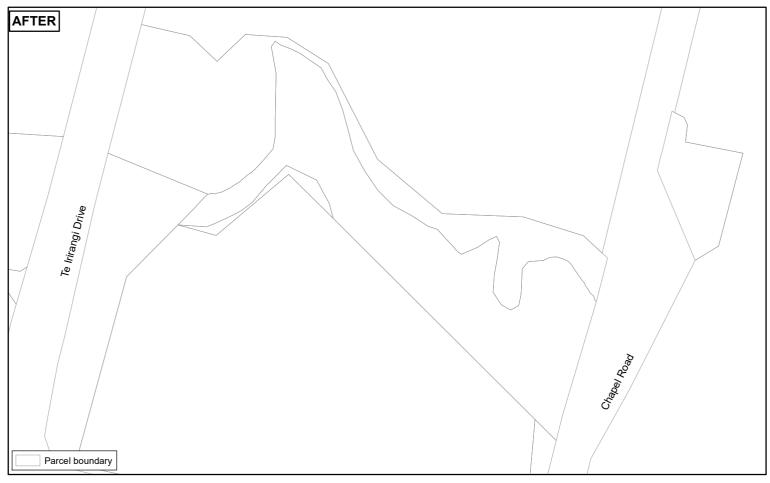




Designation Number 414 Devonport Library **Auckland Council**









Designation Number 613
Ormiston Road Stormwater Management Area
Auckland Council

